

Effective 8 December 2024

Morning services					
From Gledswood Hills (with Narellan connection)		890 c	From Camden		
841 Gledswood Hills P.S. The Hermitage Way (opp) 07:45		Camden John St before Argyle St			08:17
841 Gledswood Hills The Hermitage Way opp Sandhurst Dr	07:50	Elderslie High School			08:21
841 Gregory Hills Gregory Hills Dr after Donovan Bvd	07:55			08:27	
841 Gregory Hills Rodeo Rd opp Steer Rd	07:58	• • • • • • • • • • • • • • • • • • • •		08:34	
841 Narellan Town Centre Elyard St	08:08	Mount Annan District Centre Main St (opp)		08:40	
Transfer from Route 841 bus to Route 6030 bus Narellan Town Centre, Elyard St		891	From Currans Hill		
6030 Narellan Town Centre Elyard St	08:15	Currans	Hill Tramway Dr after Narellan Rd	08:19	08:31
6030 Mount Annan High School Welling Dr	08:25		Hill Tramway Dr opp Glenfield Dr	08:20	08:32
841 6053 From Gledswood Hills and Narel	lan		Annan Birriwa Reserve, Welling Dr (opp)	08:25	08:38
0033 Homoleuswood Hinsand Ivaren	idii	Mount Annan High School Welling Dr (opp) 08:26			08:40
Bus starts trip as Route 841 towards Narellan					
841 Gledswood Hills The Hermitage Way opp Sandhurst Dr	08:05	1017	From Badgerys Creek		
841 Gregory Hills Gregory Hills Dr after Donovan Bvd	08:10	Dadwan	re Create Inchance Farms Cata Badgeonie Crea	al. Dal	07.15
841 Gregory Hills Rodeo Rd opp Steer Rd	08:13		ys Creek Inghams Farm Gate, Badgerys Cree		07:15 07:27
841 Narellan Town Centre Elyard St 08:23					07.27
Bus then runs as Route 6053 towards school -					08:11
stay on board			Annan High School Welling Dr	11 01	08:17
6053 Narellan Town Centre Elyard St	08:30	- Iviount	, , , , , , , , , , , , , , , , , , ,		00.17
6053 Mount Annan High School Welling Dr	08:43	1021	From Catherine Field (with Narellan connection)		
From Gregory Hills (with Narellan connection)			Catherine Fields Rd after Camden Valley Way	/	07:09
850 Gregory Hills Thomas Donovan Park, Gregory Hills Dr	07:37	1021 Narellan Yandelora School, Richardson Rd 07:30			
850 Oran Park Town Centre Oran Park Dr	07:46		er from Route 1021 bus to Route 10 dson Rd	01 / bus	s at
850 St Benedicts & St Justins Schools, Hollows Dr	07:53		Narellan Public School Richardson Rd		00.02
850 Gregory Hills Camden Valley Way after Gregory Hills Dr	07:55		Mount Annan High School Welling Dr		08:02 08:17
850 Narellan Public School Richardson Rd	08:06	1017	Would Alman riigh School Weiling Di		00.17
Transfer from Route 850 bus to Route 1017 bus Narellan Public School, Richardson Rd		1029	From Leppington (with Narellan	connec	tion)
1017 Narellan Public School Richardson Rd	08:02	1029	Leppington Alma Rd opp George Rd		07:16
1017 Mount Annan High School Welling Dr	08:17		Rossmore Bringelly Rd opp King St		07:26
			Bringelly Kelvin Park Dr before Bringelly Rd		07:44
			Narellan Public School Richardson Rd		08:01
Transfer from Route 1029 bus to Route 1017 bus at Narellan Public School, Richardson Rd				sat	
		1017	Narellan Public School Richardson Rd		08:02

Continued on next page

Page 1 of 7

08:17



The bus services contained in this timetable are run by Transit Systems.

For the most up-to-date times and travel options, use the Trip Planner or Departures at transportnsw.info. There may be more travel options available than those shown in this timetable.

Times are shown in 24-hour time (e.g. 5am = 05:00, 5pm = 17:00).

1017 Mount Annan High School Welling Dr



Effective 8 December 2024

Morning services (continued...)

6011 From Harrington Park					
Harringtor	Park Oran Park Dr after Harrington Pkwy	07:51			
Oran Park Anglican College Shannon Way					
Cobbitty Macarthur Anglican High School, School Grounds					
Mount Annan High School Welling Dr (opp)					

From Narellan		
Narellan Welling Dr before Richardson Rd	08:18	
Spring Farm Richardson Rd before Liz Kernohan Dr		
Spring Farm Public School Barley Rd		
Mount Annan High School Welling Dr		

Morning bus route map - see next page

Page 2 of 7



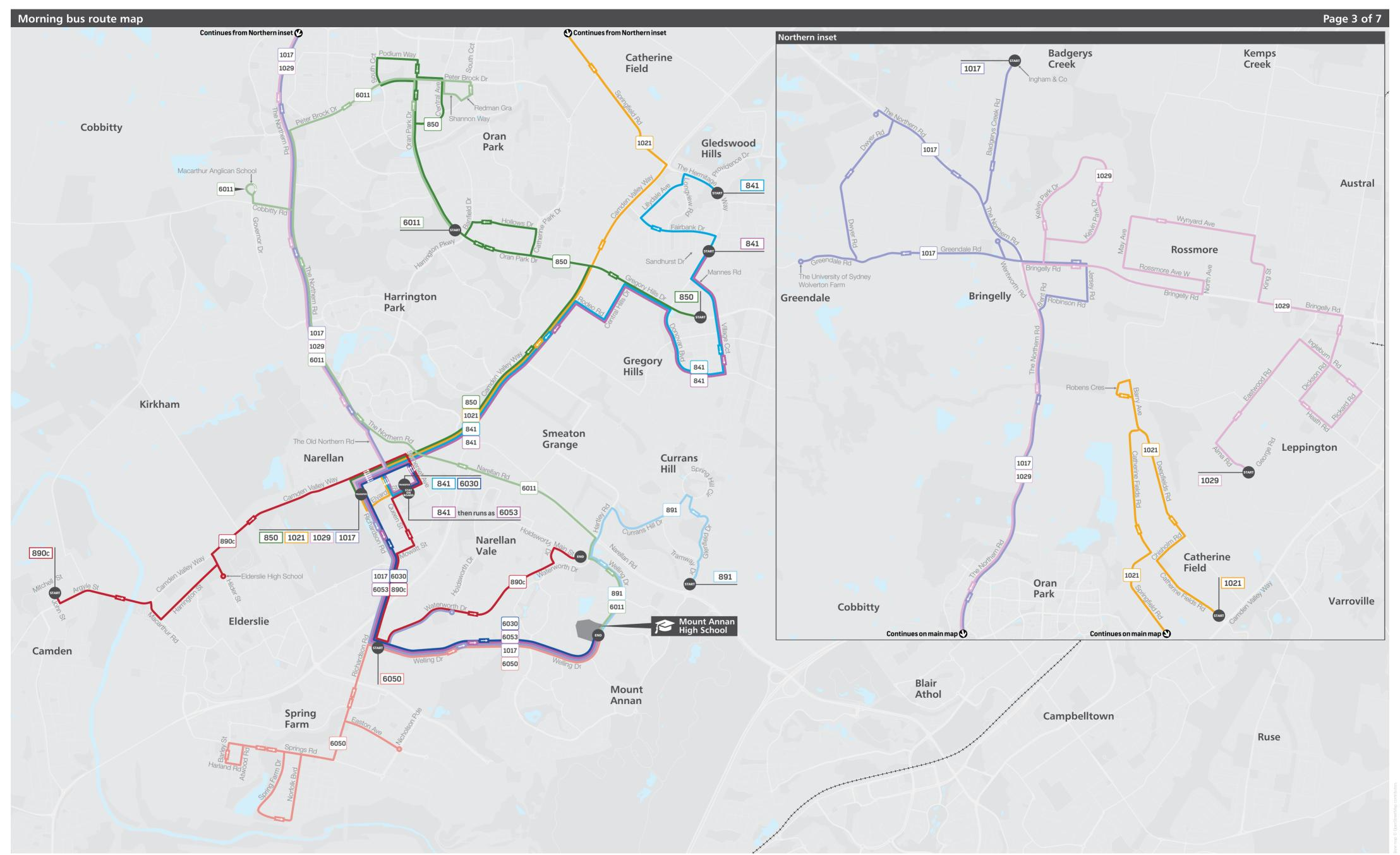
The bus services contained in this timetable are run by Transit Systems.

For the most up-to-date times and travel options, use the Trip Planner or Departures at transportnsw.info. There may be more travel options available than those shown in this timetable.

Times are shown in 24-hour time (e.g. 5am = 05:00, 5pm = 17:00).

Information contained in this timetable is subject to change without notice. It does not include times for minor stops, short term changes, real-time information or any disruption alerts.

Effective 8 December 2024







Effective 8 December 2024

Afternoon services

850 To Gregory Hills		2052 To Austral		
Board Route 2053 bus at school and travel to Yandelora School, Richardson Rd		Board Route 2053 bus at school and travel to Yandelora School, Richardson Rd		
2053 Mount Annan High School Welling Dr	15:42	2053 Mount Annan High School Welling Dr	15:42	
2053 Narellan Yandelora School, Richardson Rd	15:50	2053 Narellan Yandelora School, Richardson Rd	15:50	
For travel towards Gregory Hills transfer to Route 850 bus at Yandelora School, Richardson Rd		For travel towards Catherine Field and Austral transfer to Route 2052 bus at Yandelora School, Richardson Rd		
850 Narellan Yandelora School, Richardson Rd	15:50	2052 Narellan Yandelora School, Richardson Rd	b 15:50	
850 Harrington Park Camden Valley Way opp Turner Rd	15:56	2052 Catherine Fields Rd after Camden Valley Way	15:58	
850 Oran Park Town Centre Oran Park Dr	16:00	2052 Catherine Field Camden Valley Way at Deepfields Rd	16:09	
850 Gregory Hills Thomas Donovan Park, Gregory Hills Dr	16:06	2052 Austral Edmondson Ave before Fifteenth Ave	16:43	
891 To Currans Hill		2053 To Austral		
Mount Annan High School Welling Dr	15:33	Mount Annan High School Welling Dr	15:42	
Currans Hill Tramway Dr before Narellan Rd	15:45	Narellan Vale Elizabeth Macarthur H.S., Waterworth Dr	15:45	
2007 To Glenfield		Narellan Yandelora School, Richardson Rd	15:50	
		Bringelly Public School Wentworth Road	16:03	
Board Route 2053 bus at school and travel to		Austral Bringelly Rd at Kelly St	16:35	
Yandelora School, Richardson Rd		6516 To Spring Farm		
2053 Mount Annan High School Welling Dr	15:42			
2053 Narellan Yandelora School, Richardson Rd	15:50	Mount Annan High School Welling Dr (opp)	15:08	
For travel towards Glenfield transfer to Route 2 bus at Yandelora School, Richardson Rd	007	Spring Farm Springs Rd after Ettlesdale Rd	15:33	

15:50

16:38

To Casula 2044

Board Route 2053 bus at school and travel to Yandelora School, Richardson Rd				
2053 Mount Annan High School Welling Dr	15:42			
2053 Narellan Yandelora School, Richardson Rd	15:50			
For travel towards Casula transfer to Route 2044 bus				
at Yandelora School, Richardson Rd				

2044 Narellan Yandelora School, Richardson Rd	15:55
2044 Casula Mall Kurrajong Rd (opp)	16:45

Explanation of definitions and symbols

2007 Narellan Yandelora School, Richardson Rd

2007 Glenfield Station Railway Pde

bus runs express to Catherine Fields Rd after Camden Valley Way

bus runs express to Mowatt St before Rudd St, Narellan

Continued on next page

Page 4 of 7

15:43

16:07

15:37

15:53

a15:09

15:23

15:26



The bus services contained in this timetable are run by Transit Systems.

For the most up-to-date times and travel options, use the Trip Planner or Departures at transportnsw.info. There may be more travel options available than those shown in this timetable.

Times are shown in 24-hour time (e.g. 5am = 05:00, 5pm = 17:00).

Information contained in this timetable is subject to change without notice. It does not include times for minor stops, short term changes, real-time information or any disruption alerts.

6521 To Camden

6554 To Currans Hill

6569 To Narellan

Mount Annan High School Welling Dr (opp)

Mount Annan High School Welling Dr

Mount Annan High School Welling Dr

Narellan Mowatt St before Rudd St

Narellan Town Centre Elyard St

Currans Hill Tramway Dr before Narellan Rd

Camden St Paul's Catholic Primary School, John St



Effective 8 December 2024

A Cr		/	\
Afternoon	SALVICAS	continued	
AILCIIIOOII	SCI VICCS	COLLULIACE	/

6573 To Oran Park 6580 To Gledswood Hills

Mount Annan High School Welling Dr15:07Mount Annan High School Welling Dr15:07Oran Park Anglican College Shannon Way15:31Gledswood Hills Lillydale Ave at Rochford Rd15:30

Afternoon bus route map - see next page

Page 5 of 7



The bus services contained in this timetable are run by Transit Systems.

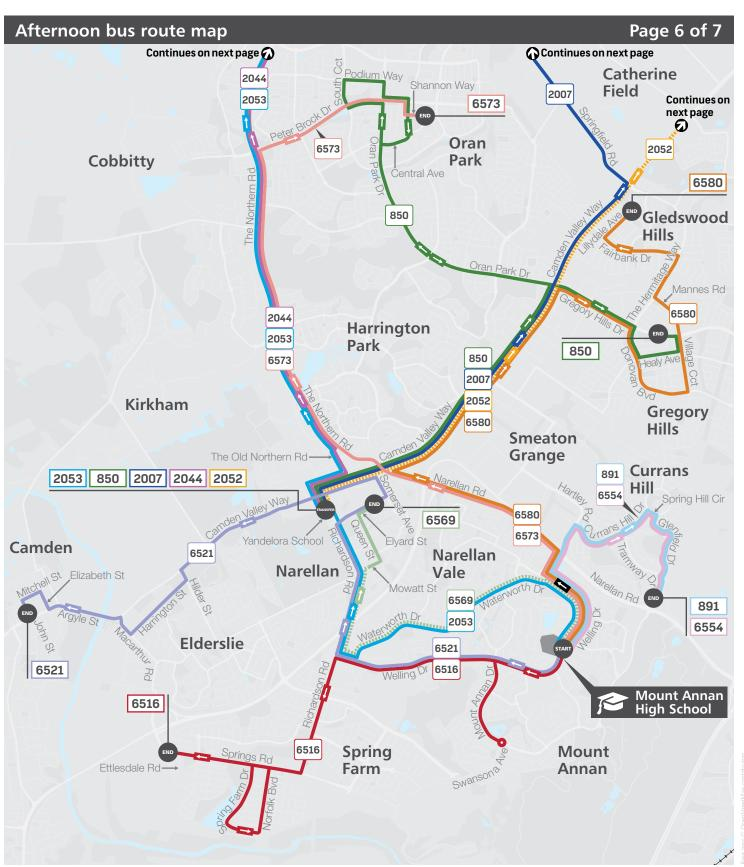
For the most up-to-date times and travel options, use the Trip Planner or Departures at transportnsw.info. There may be more travel options available than those shown in this timetable.

Times are shown in 24-hour time (e.g. 5am = 05:00, 5pm = 17:00).

Information contained in this timetable is subject to change without notice. It does not include times for minor stops, short term changes, real-time information or any disruption alerts.



Effective 8 December 2024





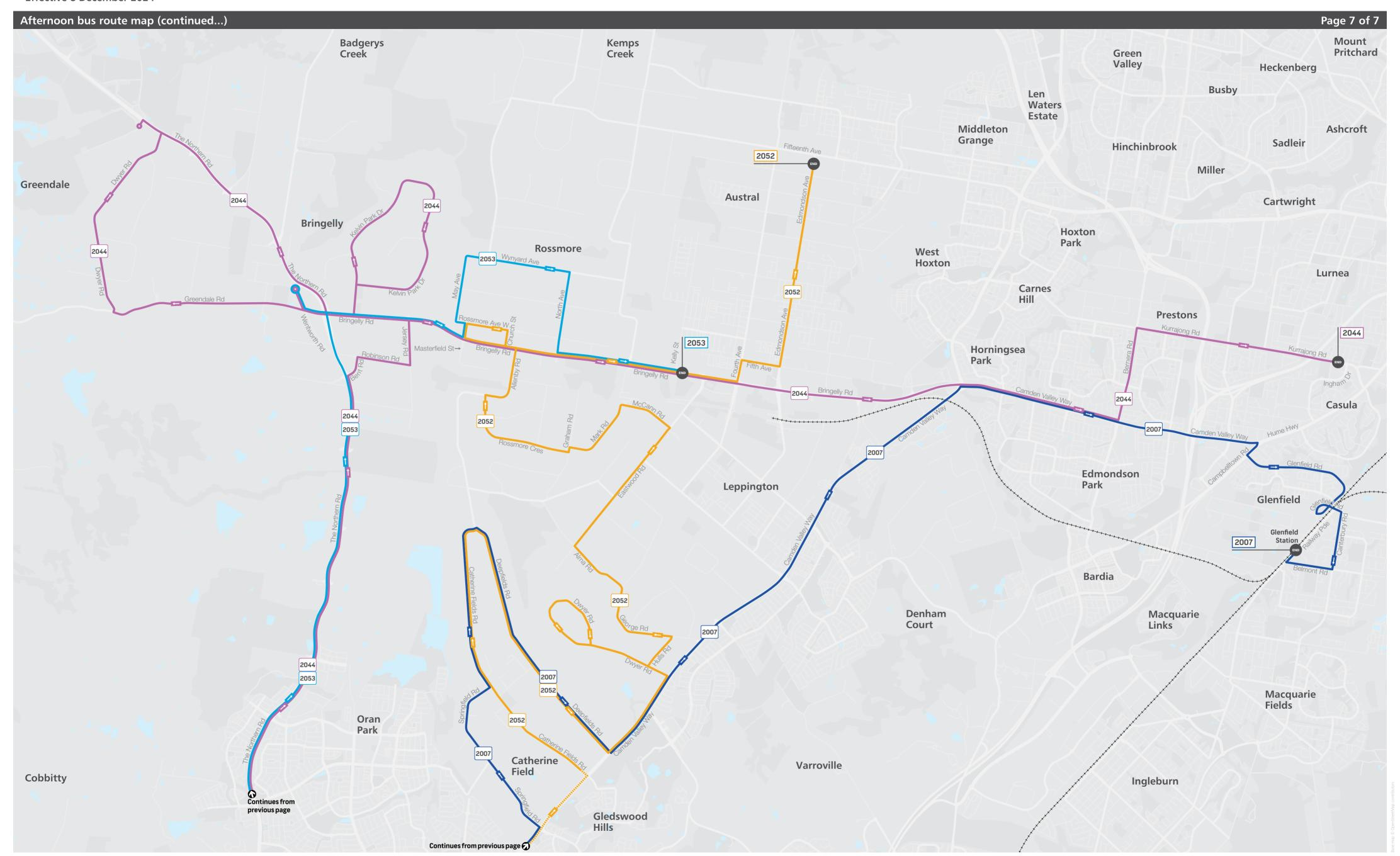
The bus services contained in this timetable are run by Transit Systems.

For the most up-to-date times and travel options, use the Trip Planner or Departures at transportnsw.info. There may be more travel options available than those shown in this timetable.

Times are shown in 24-hour time (e.g. 5am = 05:00, 5pm = 17:00).

Information contained in this timetable is subject to change without notice. It does not include times for minor stops, short term changes, real-time information or any disruption alerts.

Effective 8 December 2024





The bus services contained in this timetable are run by Transit Systems.

TRANSIT For the most up-to-date times and travel options, use the Trip Planner or Departures at transportnsw.info. There may be more travel options available than those shown in this timetable.

Times are shown in 24-hour time (e.g. 5am = 05:00, 5pm = 17:00).

Tap on and tap off every time

because it tells us how many people are using public transport. This allows us to better plan services for you.



It is a condition of the School Pass Terms and the Student Codes of Conduct when travelling that students in possession of the School Opal card must tap on and tap off every time when using public transport to travel to and from school. Per section 3.2 of the Opal Privacy Policy, Transport for NSW collects information from taps on and taps off to support coordination, planning and policy development for transport, transport services and transport infrastructure.



